## AGREEMENT

THIS AGREEMENT entered into this 11th day of March , 2002, by and between the NORTH HAMPTON ASSOCIATION, INC., hereinafter referred to as "North Hampton", and the BOARD OF COUNTY COMMISSIONERS OF NASSAU COUNTY, FLORIDA, a political subdivision of the State of Florida, hereinafter referred to as "County.

FOR and IN CONSIDERATION of the sum of Ten and no/100 Dollars (\$10.00) and other mutually agreed upon consideration, the parties agree as follows:

- 1. North Hampton, its successors and assigns, shall be solely responsible for the maintenance of the landscaping, associated irrigation systems, and project signage located within the right-of-way and associated easements as set forth on the attached Exhibit "A". Exhibit "A" is identified as the approved "North Hampton-AlA Entrance Landscape Plan, Sheet LS2, as prepared by Basham Design Group, Inc., dated June 20, 2000.
- 2. North Hampton, its successors and assigns, indemnifies and holds harmless the County, including its officers, agents and employees, from any and all liability whatsoever, as a result of the maintenance of the landscaping, associated irrigation systems, and project

signage. Said indemnification includes attorney's fees and costs associated with any litigation.

- 3. North Hampton, its successors or assigns, shall maintain the landscaping pursuant to standards to be established by the County.
- 4. County may enforce this Agreement through specific performance and any and all legal and equitable remedies.
- 5. County shall allow North Hampton to place project signage and landscaping with associated irrigation, subject to County approval, in the area indicated on the attached Exhibit "A", based upon the terms of this Agreement. County shall have the right to allow additional signage on the property set forth in Exhibit "A" to accommodate future development. Should the County allow additional signage, this Agreement shall be modified to specifically set forth the signage and the responsible party for maintenance. Any future signage allowed shall be consistent with the design standards established by North Hampton.
- 6. Should the County have to seek enforcement of this Agreement, and if they are the prevailing party, they shall be entitled to attorney's fees and costs.
  - 7. The Agreement may be further modified with the

consent of both parties.

BOARD OF COUNTY COMMISSIONERS NASSAU COUNTY, FLORIDA

Its: Chairman

ATTEST:

J. M. CHIP"

Its: Ex-Officio Clerk

Approved as to form by the

Nassau County Attorney

NORTH HAMPTON ASSOCIATION, INC.

ROBERS POSTMETHWAITE

President Its:

h/anne/agreements/north-hampton-right-of-way

THIS DRAWING IS AN INSTRUMENT OF SERVICE AND THE PROPERTY OF BASHAM DESIGN GROUP, INC. AND SHALL REMAIN THEIR PROPERTY. THE USE OF THIS DRAWING IS RESTRICTED TO THE ORIGINAL SITE FOR WHICH IT IS PREPARED AND PUBLICATION THEREOF IS EXPRESSLY LIMITED TO SUCH USE.

REVISION

35

sidewalk DISCRIPTION

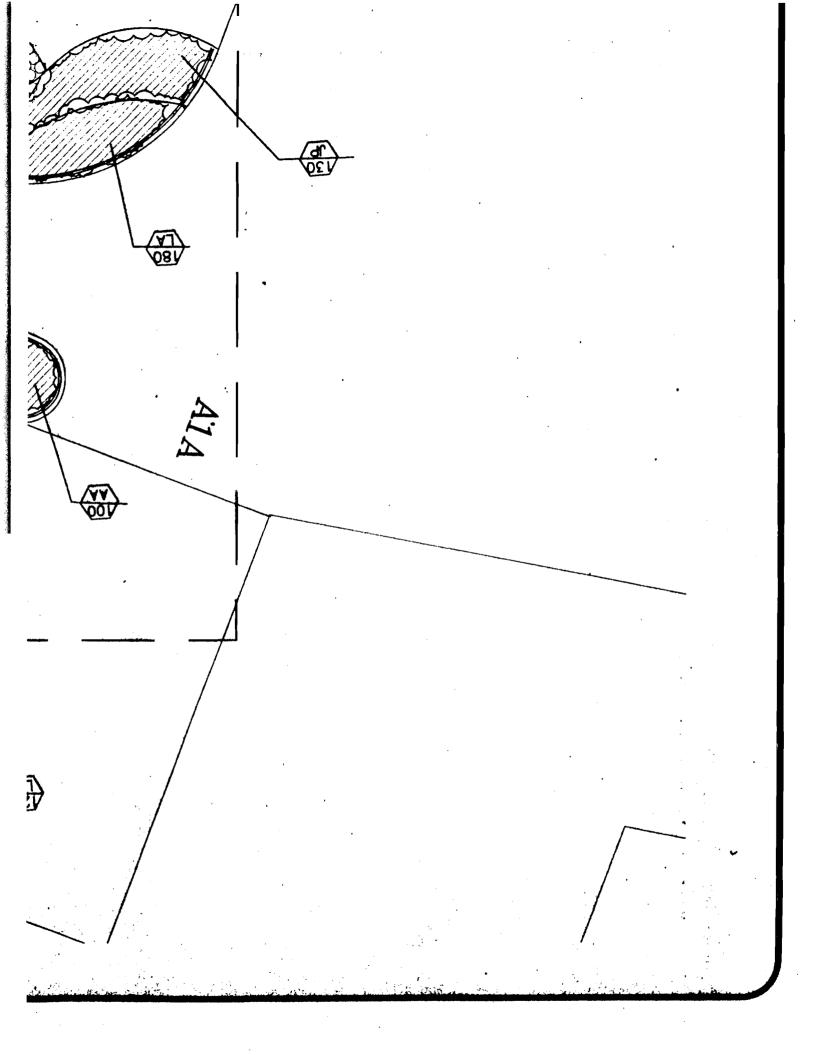
1002-1002 Z-A

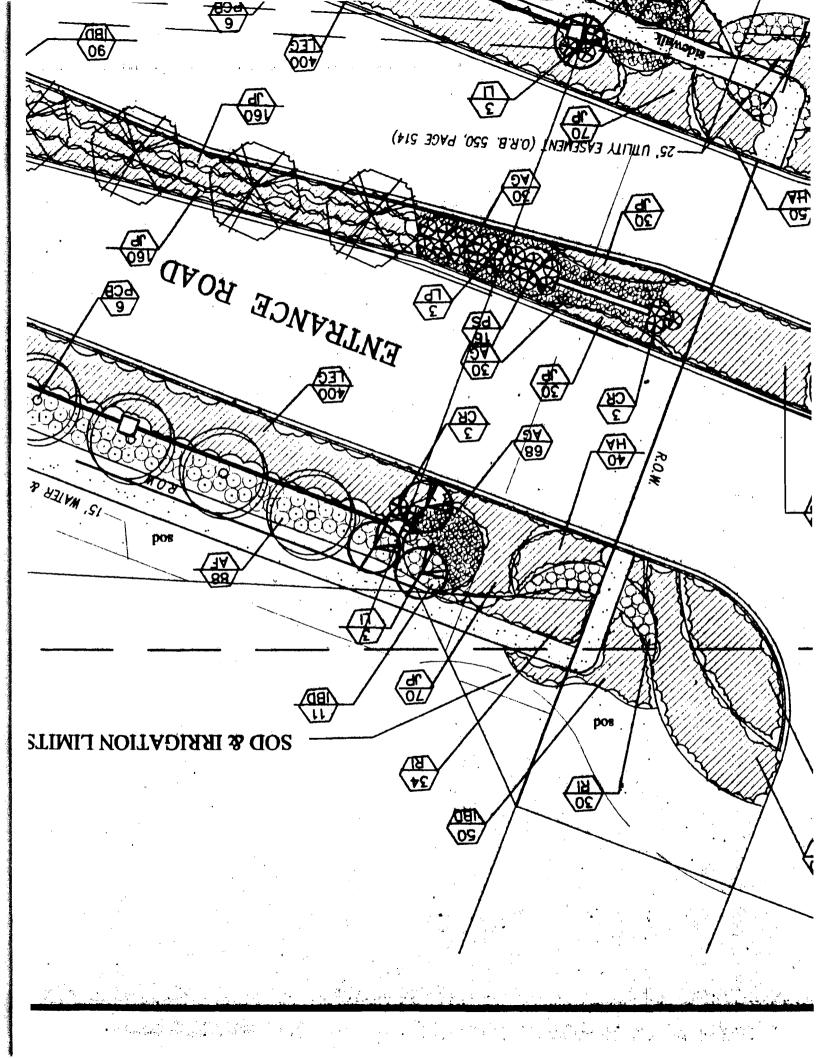
Box #1101

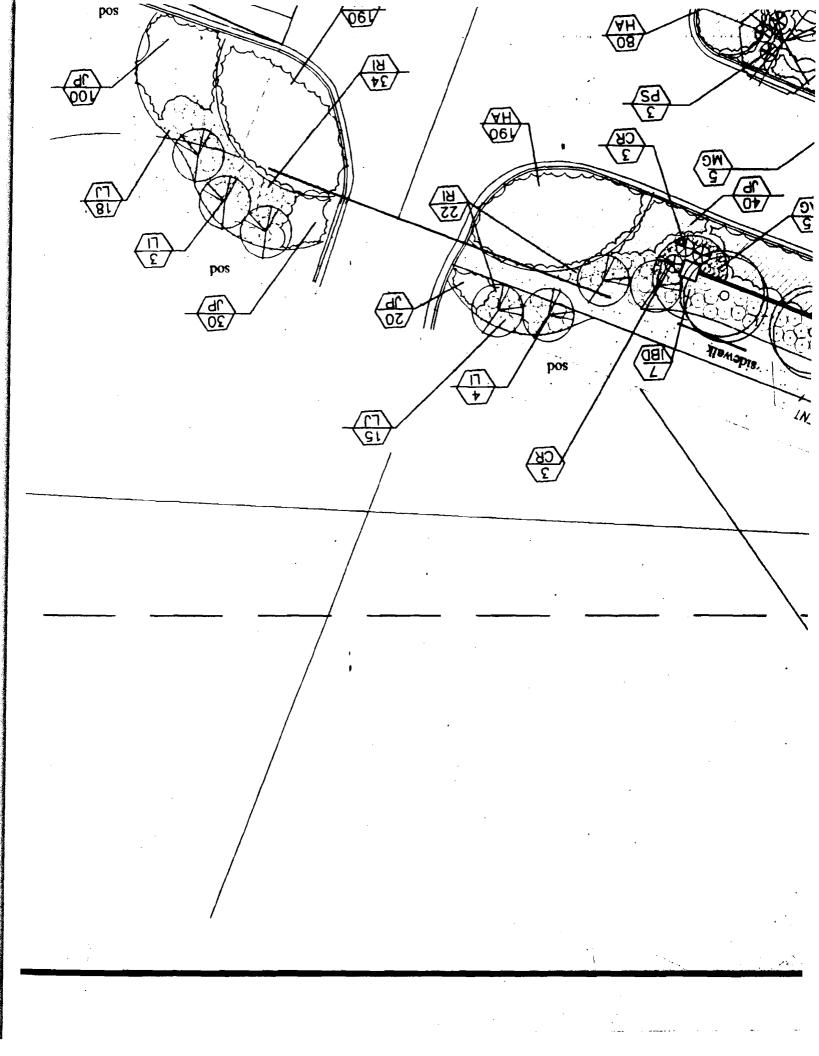
Contracts and Agreements

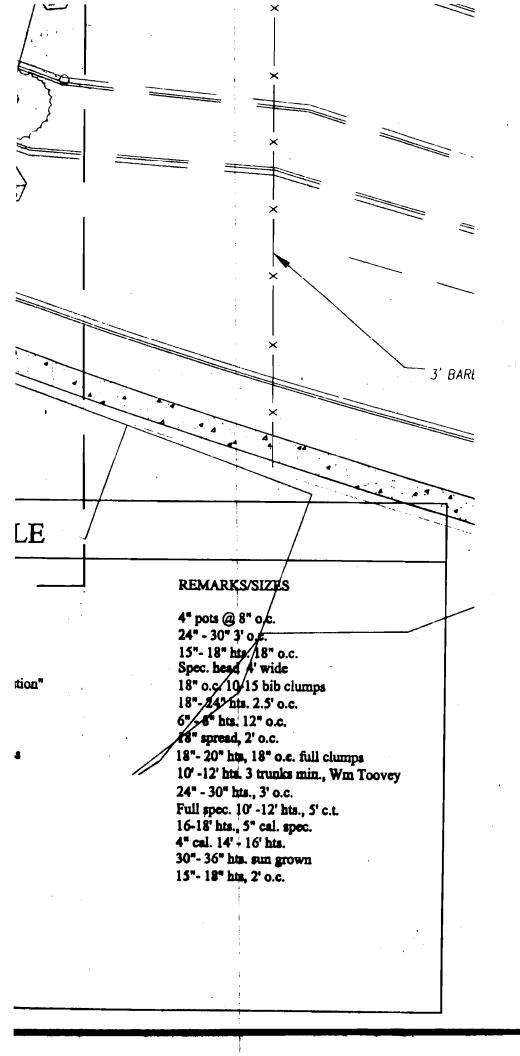
Full Landscape Map located in

UNTY, FLORIDA ANDMAR RESORTS INC. ANCE LANDSCAPE PLAN











BASHAIVI BESIGN SPOUR BYS

DESIGN GROUP, INC.

ARCHITECTURE · LANDSCAPE · SIGNAGE

8850-A GOODBY'S EXECUTIVE DR. JACKSONVILLE, FLORIDA 32217-4674 (904) 731-2323 FAX (904) 731-2699 E-mail: TheGroup@Bashamdesign.com

Exh "A"

DRAWN BY C.S.D.

CHECKED BY P.M.B.

DATE

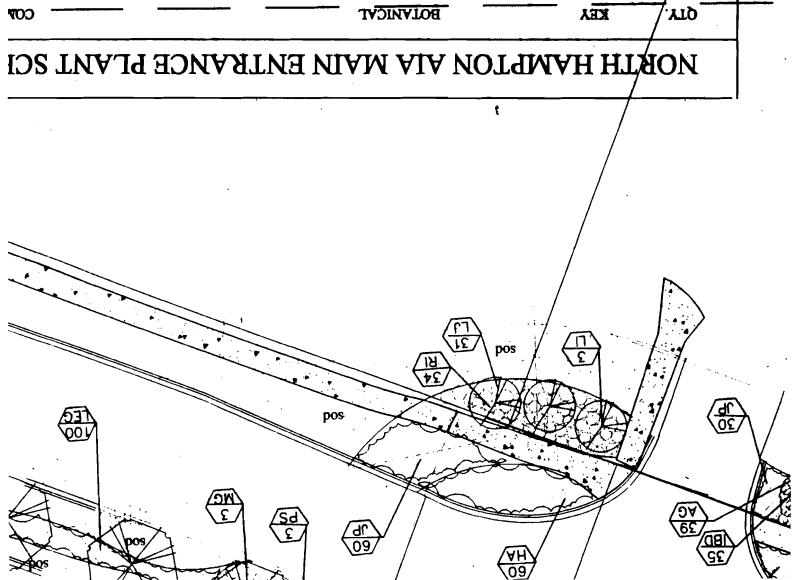
JUNE 20,12000 JOB NO.

98-108G

SHEET NO.

LS2

of 3 sheets



sibal	saibai sigeloidasi	TE .	195
ांत्र .	Philodendron selloans	PS.	87
Brad	Pyrus calleryana Bradford	PCB	13
BiM	Magnolia grandiflora	MO	8
• Fatio	Liguatum Patio Tree	T	3
m <b>S</b> i7	Ligustrum Japonica	n	19
<b>ඡා</b> ා	Lagaratoeia indica	n	81
<b>Inni</b> O	Litiope evergreen Chint	DET	006
Para	inoring gerne personii	ď	0901
Blue	Juniperus Blue Pacific		730
BW6		ien ien	607
Day	Lick burfordi Dwarf	<b>G81</b>	,
	Cycas revoluta Hemerocallis allapatan	VH.	0/7
ogaz	· · · · · · · · · · · · · · · · · · ·	CR	87
ie8y	Agapanthus Africanus	ĐY	7\$7
moï	Azales formosa	<b>VE</b>	907 1001
Scas	sisunnA	<b>VV</b>	100
CO7	BOTANICAL	KEA	
			,

20D: Stenotspirum secundatum Floratan St. Augustine 3" X 1' X 2' Fresh cut

MULCH: GRADE "A" CYPRESS MULCH 3" THICK ALL PLANTED BEDS

EXISTING SIGN

SEMENT (O.R.B. 550, PAGE 514)

THESE PLANS REFLECT IMPROVEMENTS THAT MAY REQUIRE SPECIAL S, VARIANCES OR OTHER APPROVALS REQUIRED BY LOCAL AND STATE VG OFFICIALS. THE CONTRACTOR AND/OR OWNER ARE RESPONSIBLE E APPROPRIATE PERMITS REQUIRED FOR CONSTRUCTION OF THESE YEMENTS, PRIOR TO ANY CONSTRUCTION.

\* ENTRANCE LANDSCAPE PL

SCALE : 1"=20

